





# INDICATE International Network for a Digital Cultural Heritage e-Infrastructure



# Title of presentation

Author Institution, country

International workshop: Geocoded cultural content Ljubljana, 7<sup>th</sup> February 2012



Department Of Antiquities Of Jordan

MEGA - JORDAN


- Ahmad Lash
- Tawfiq al-Huniti

 the oldest archaeological site discovered in Jordan, dated to more than 500,000 years

 there is more than 10,900 archaeological sites registered in Jordan until now



# **Jordanian Archaeological Sites**

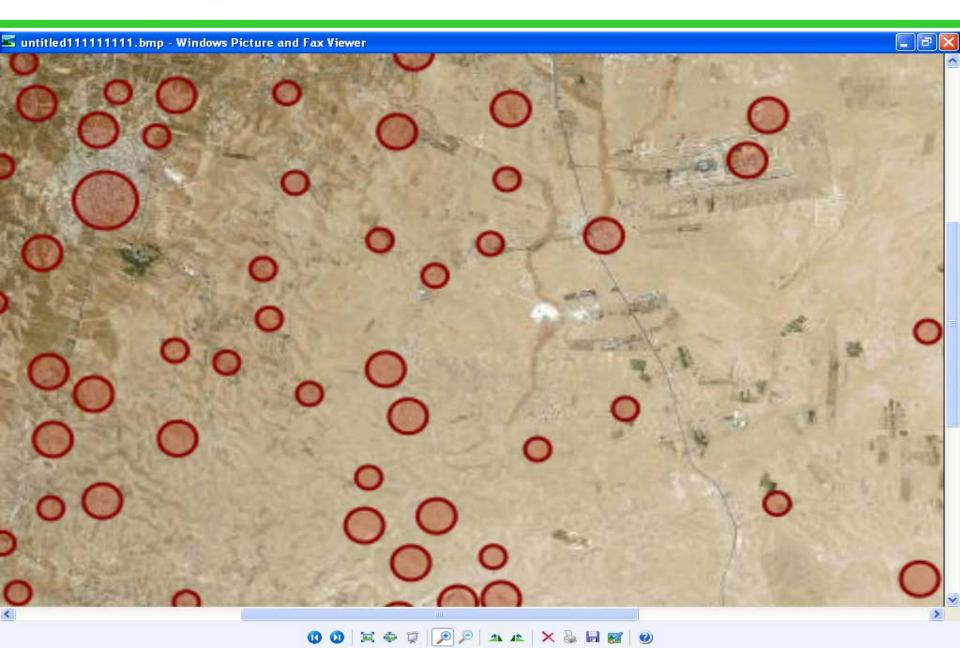








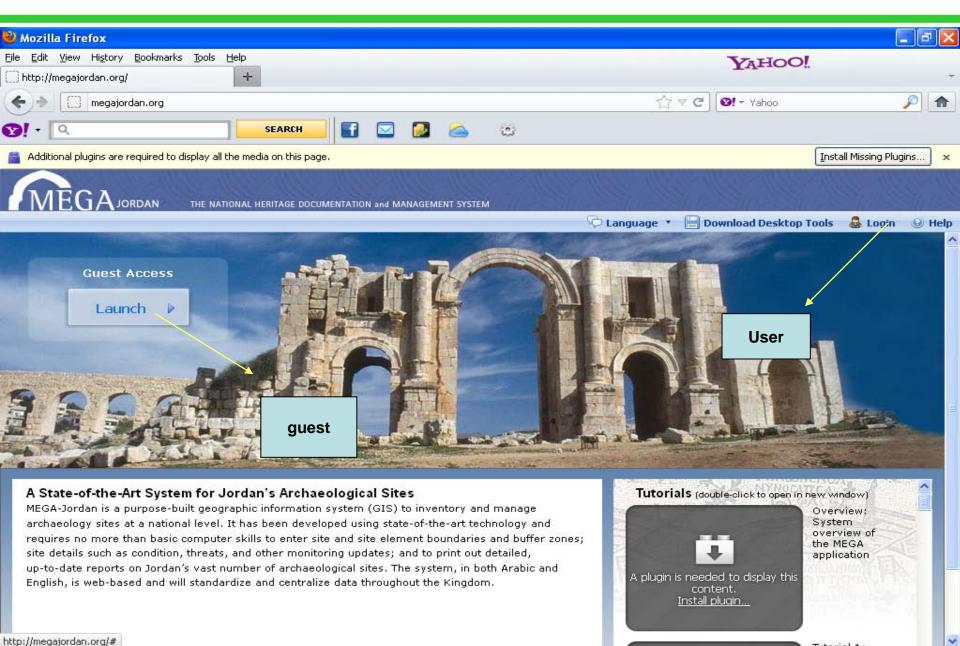
## **Jadis Sites**



 Mega-Jordan has been developed through partnerships between the Getty Conservation Institute, World Monuments Fund, and Jordanian Department Of Antiquities  The Middle Eastern Geodatabase for Antiquities (MEGA)- Jordan is a custom-built geographic information system (GIS) specifically designed to inventory, manage, and protect Jordan's archaeological sites at the national level

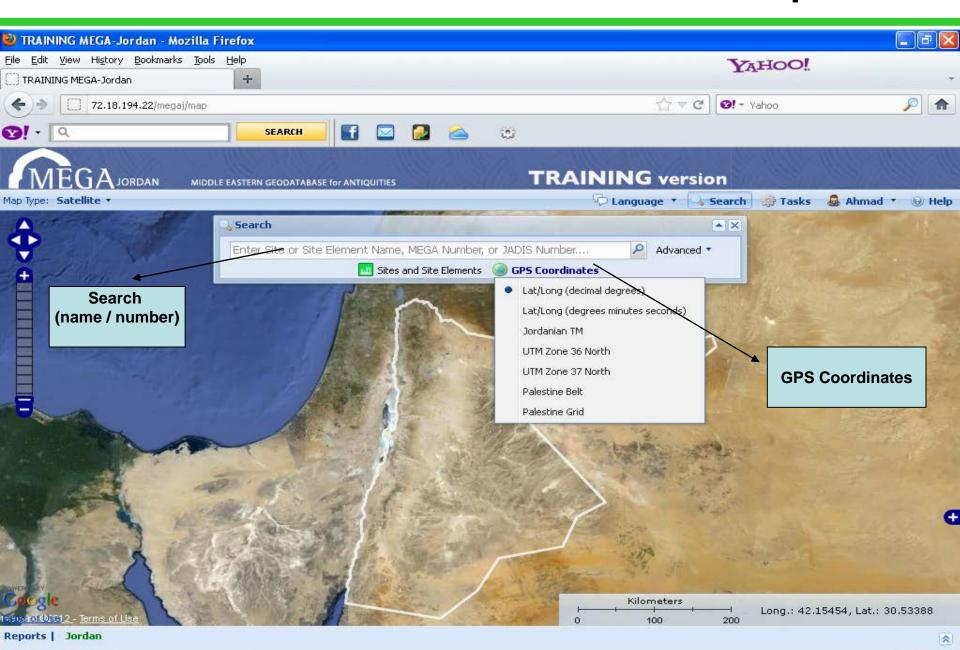


# Megajordan.org





# **Search Options**





# Site card filling





## **Site Card**

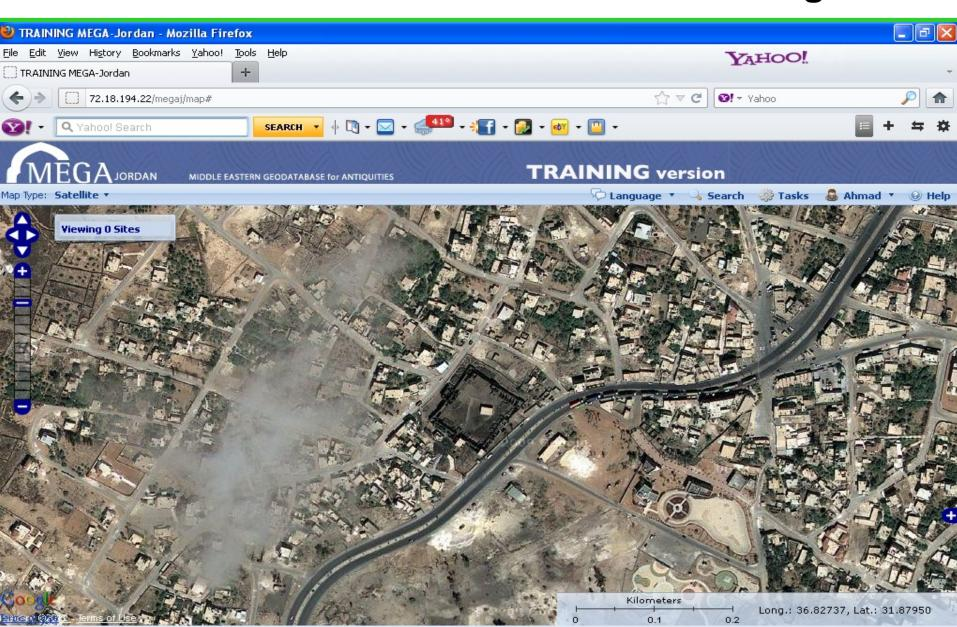
Site Identific	cation											قع	هي ڌ ل م	افيد د
					igator(s)' Institution					حىد هي ة ل مق ع لُ مِفِرِس ة لَنَهُ عَلَى الله احث				
Investigation Date ئالونللەت SITE Primary Name			Name	ie			M الأرم الأرباري للمقاع			MEGA Site Number (if not new site رقم لامقع موج (اللجيكان مقع) جوداً)				
CYTE ELEMENT													c 2. 1	
SITE ELEMENT Element Code   ELEMENT Primary Name   Oth		Other E	Other <b>Element</b> Name(s) الأسماء الأخرى للتكافي			Period Code(s)			ر موز )	<b>پیسر لاہتےع</b> Topography Code برمز الطوغيفلي رمز(ر.				
Sketch of SI	TE ELEMENT						l					لىقع	المحادد	خطه
														_
										_	_		_	_
						-			-	-	+		+	+
				-		+	-	-	-	-	+		+	+
						+	_			-	-		+	+
							-		-		-		-	+
				+			_			-	+		+	+
										$\dashv$	+		+	+
													$\top$	+
														Ť
													_	
				_									_	4
						+			-	_	_		_	+
Approximate Sk	etch Scale:						4:	ال مخطم	استقهم	ف	Elevat	on (m	)	
	Coordinates mir	nimum of 3 coordin	nates)		تار	لاث احط			ىلىيات لىم	- 1	,	طح لهاح	سنو و	رف
	Longitude				خط الطو	Latitu							ورض	طالخ
٤ #الإحطيات	Example:	36.xxxxx E			ىثېال:	Exam	iple:	3	1.xxxx	ΧN				: بال
Comments:													2 :	عيفا
			Additio	nal coor	dinates	on att	ached el	hoot	5.5	V 5=	ج فيىصو	13510 16	والحاك أ	-1 5 1

#1 NEW SITE	FIELD CARD				ا بطق ة يمدان <b>مقع جيد</b>
Site Identification					ميد هيية لمقع
Investigator(s)		الهاحث	Investigator(s	)' Institution	امۇرىس، ئىللىغلىھا ئىداخت
Investigation Date	القالي خ المساحث	Site Primary I	Name		لأرم الأرادي للمقاع
Other <b>Site</b> Name(s)					الأرماء الأخرى للمهقع
Site Governorate, District,	/Province, Municip	۽ ٻيانھيءَ    ality	مخلظة إلى اعترضا	DoA Office Respons	
					لجنب عارة الشار العبرةول عن العقع
Describe Significance	e of Site				س ف أهوة ل مق ع
Scientific Value					غِيمة للغِيءَ
Historical Value					نى م دَ السَّادِي فِي دَ
Aesthetic Value					يىمة ل <i>ُا</i> جِمِ <b>لِي</b> ة
Social Value					فيهة الانتجاعية
Spiritual Value					تهيمة للدوحلية
Comments (e.g. direct	tions to Site or	notos on assu	uracy of Site h	oundary):	
Comments (e.g. direc	tions to site of 1	lotes on acct	iracy or site b	ouridary).	



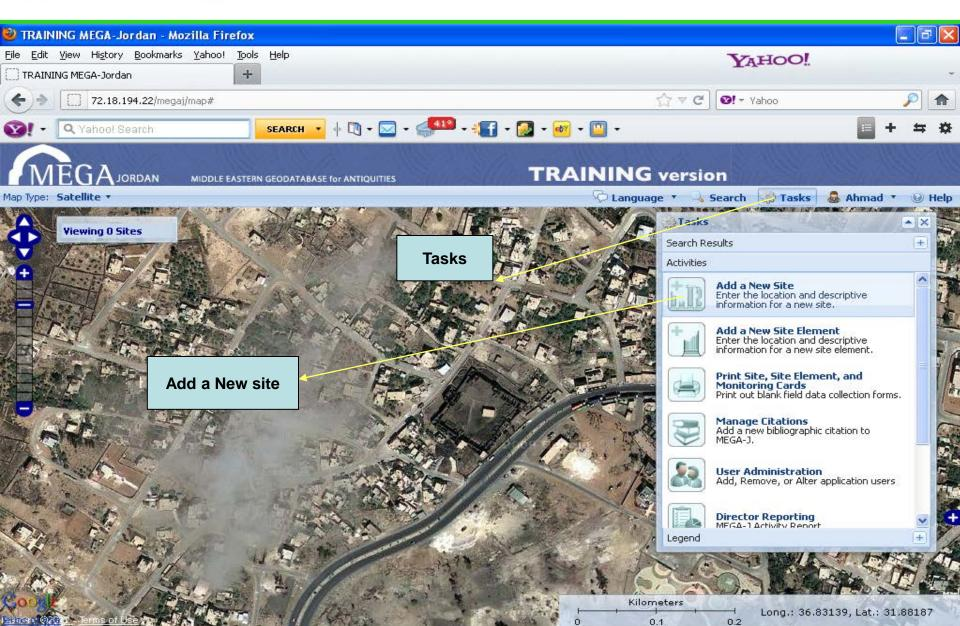
Reports | Jordan > ZARQA > El-Azraq

# creating site



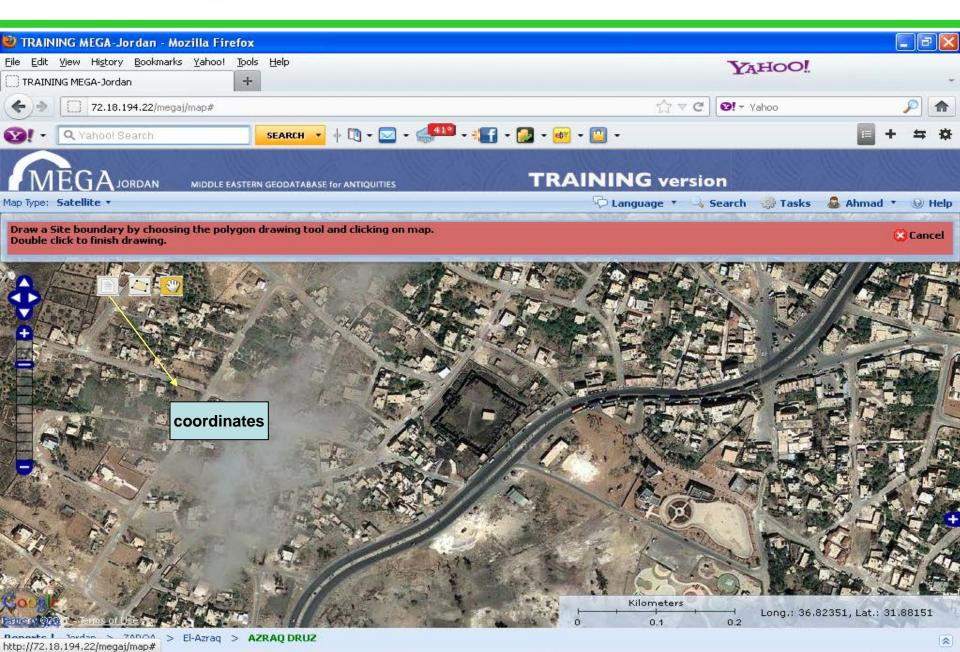


#### Add a New Site



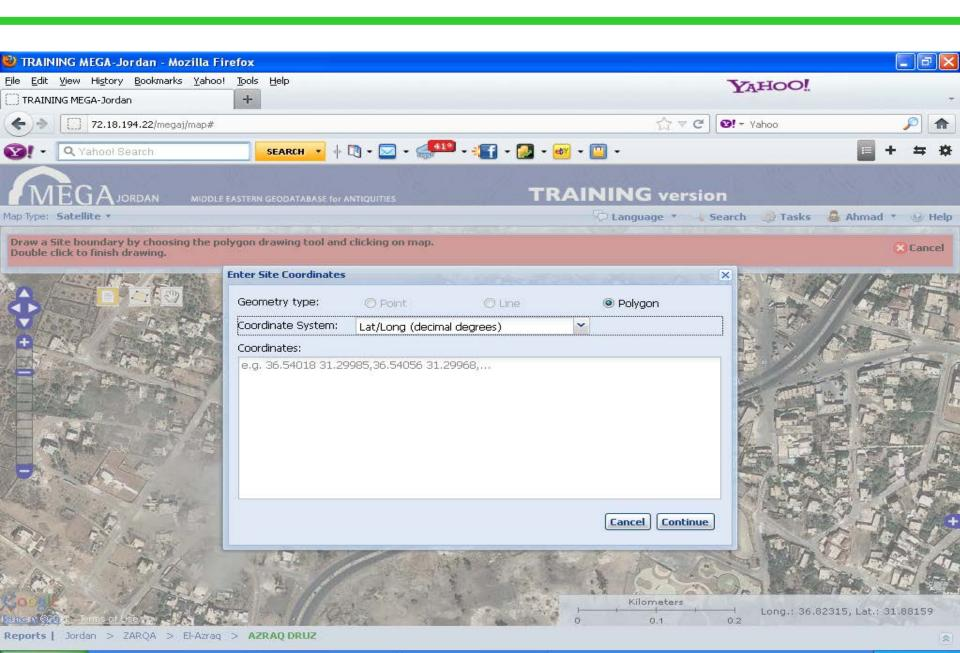


#### **Add New site**



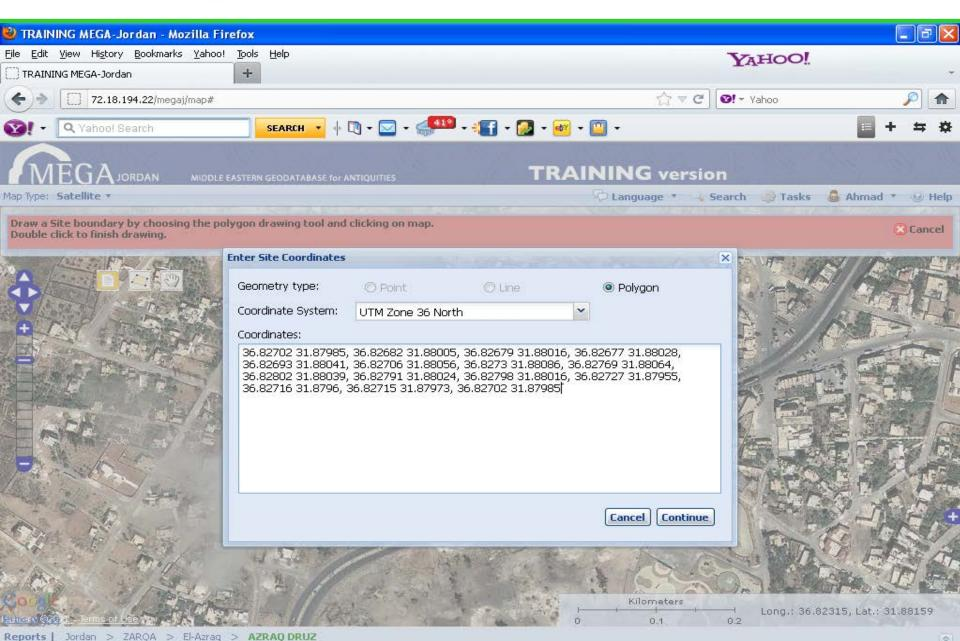


#### Add new site



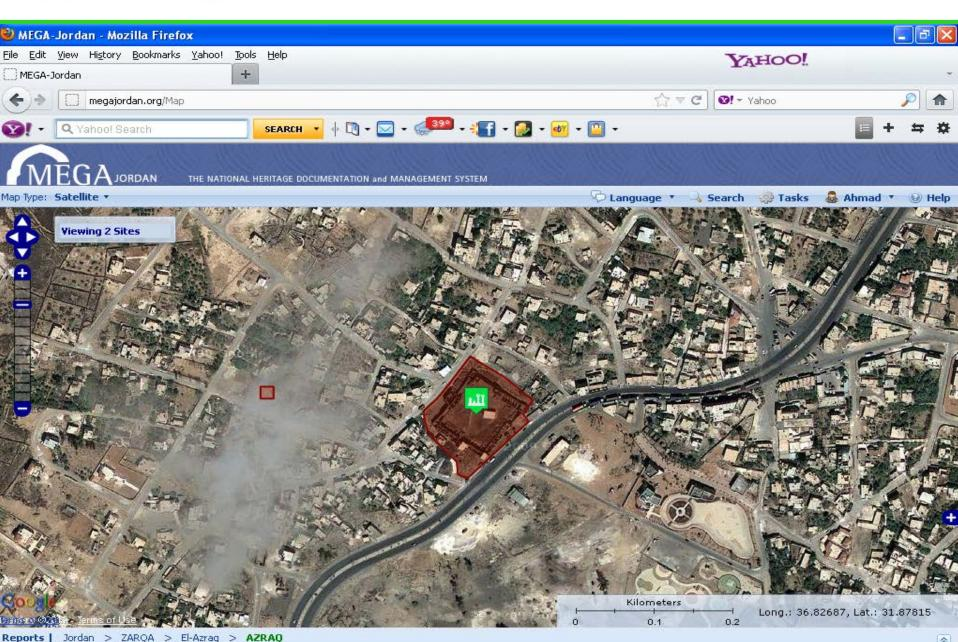


#### Add new site



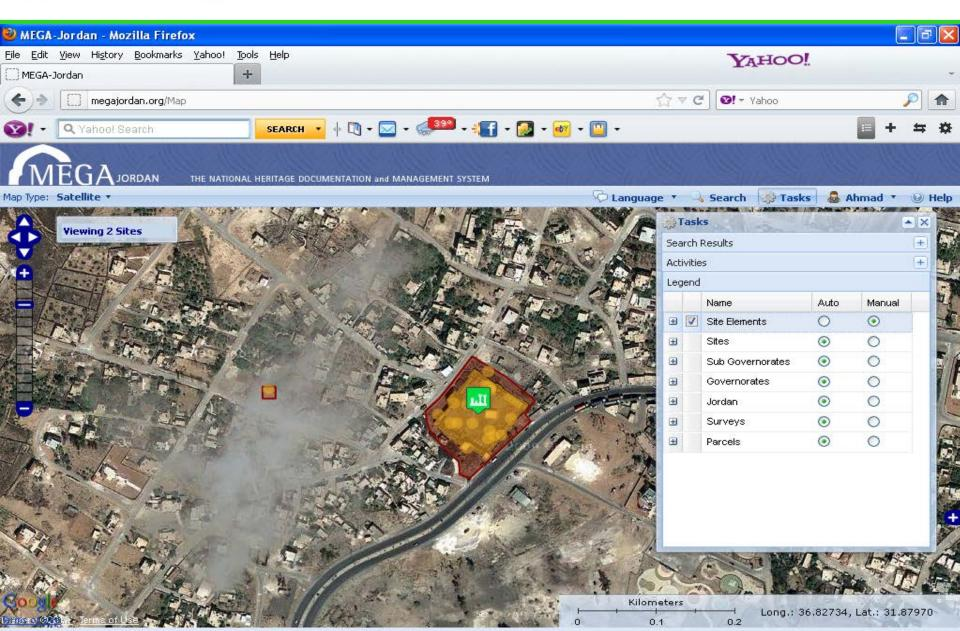


#### **New site**

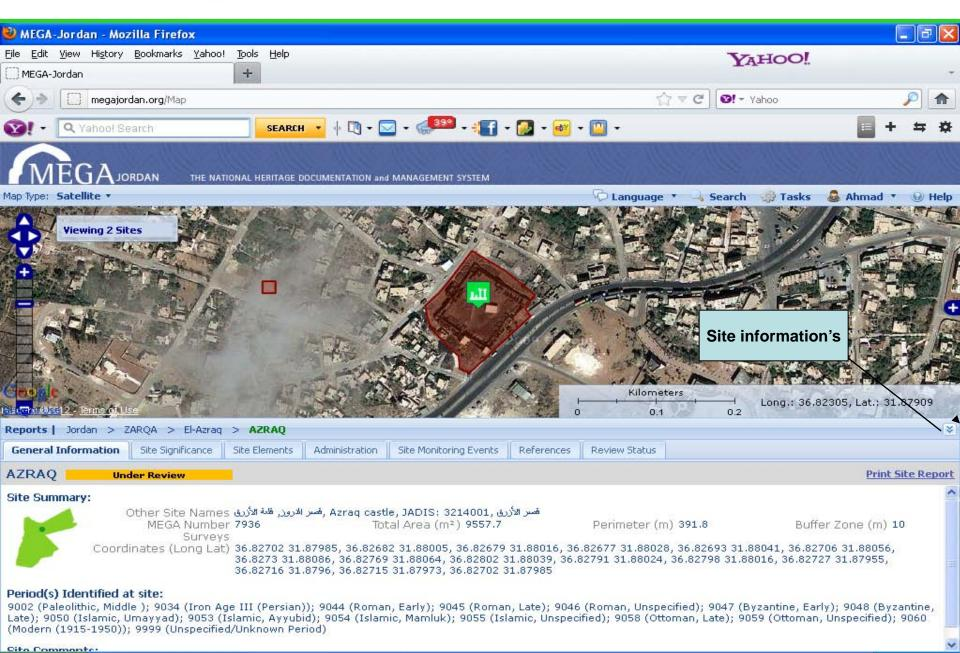




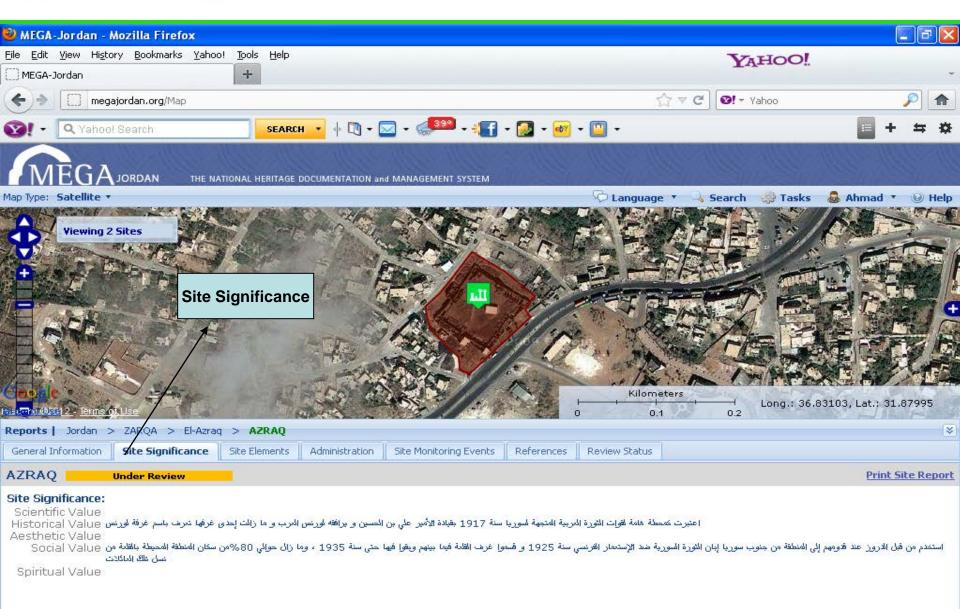
#### **Add site Elements**



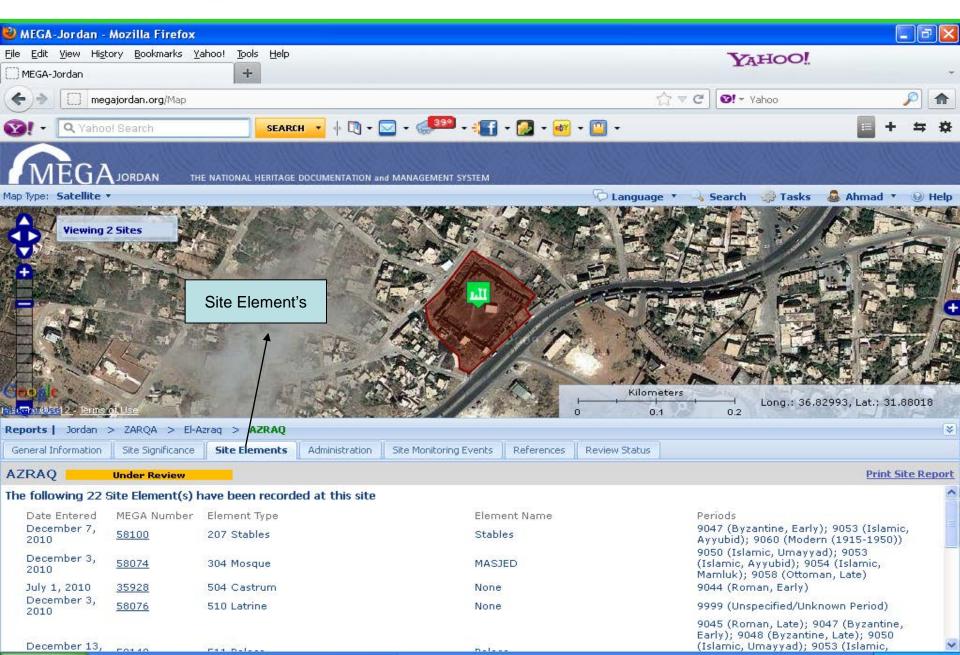




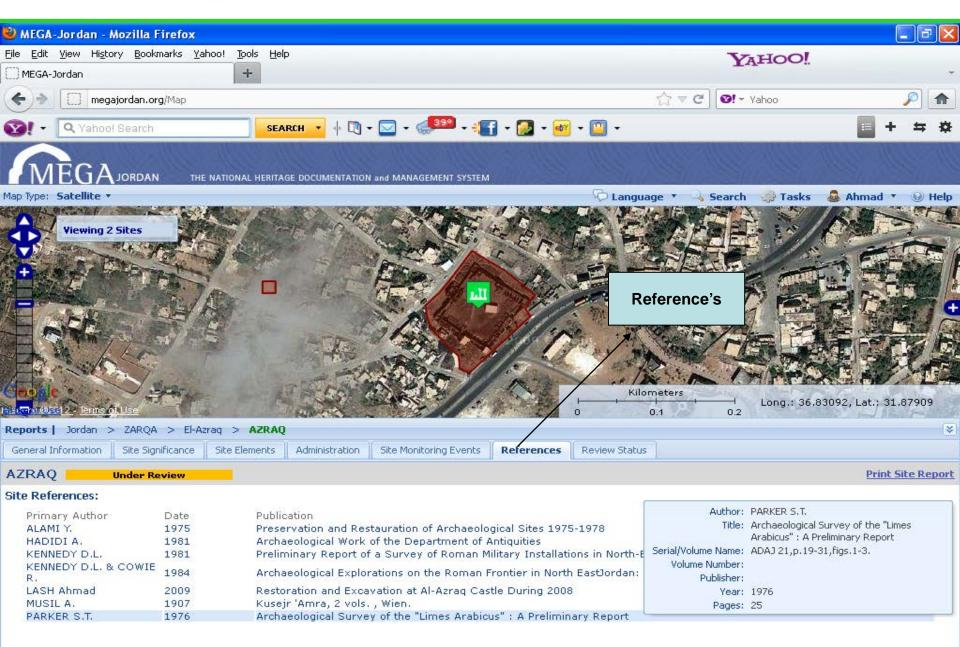






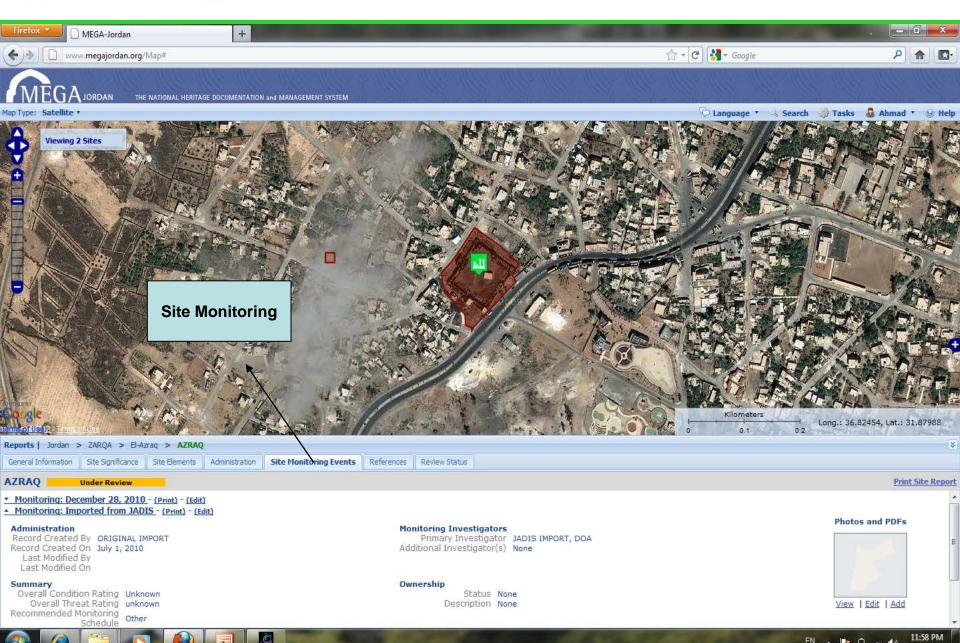








#### Site Information's





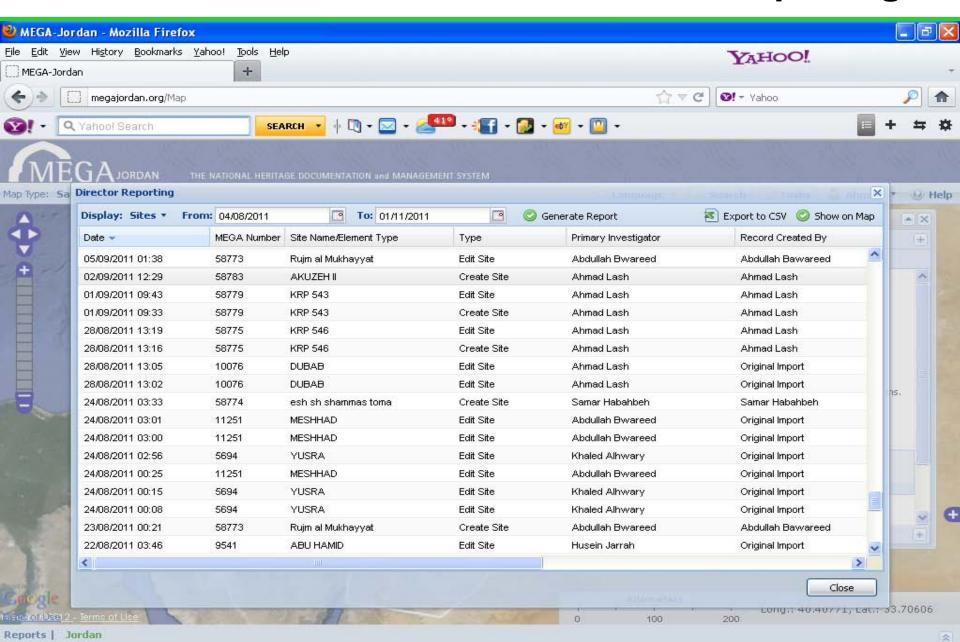
## **Director Reporting**







# **Director's Reporting**



 Finally we don't want to say that MEGA Jordan is a perfect system

 but it could be one of the good systems to protect, manage, inventory and monitoring archaeological sites



Thank you for your attention

- Ahmad Lash
- Tawfiq al Huniti